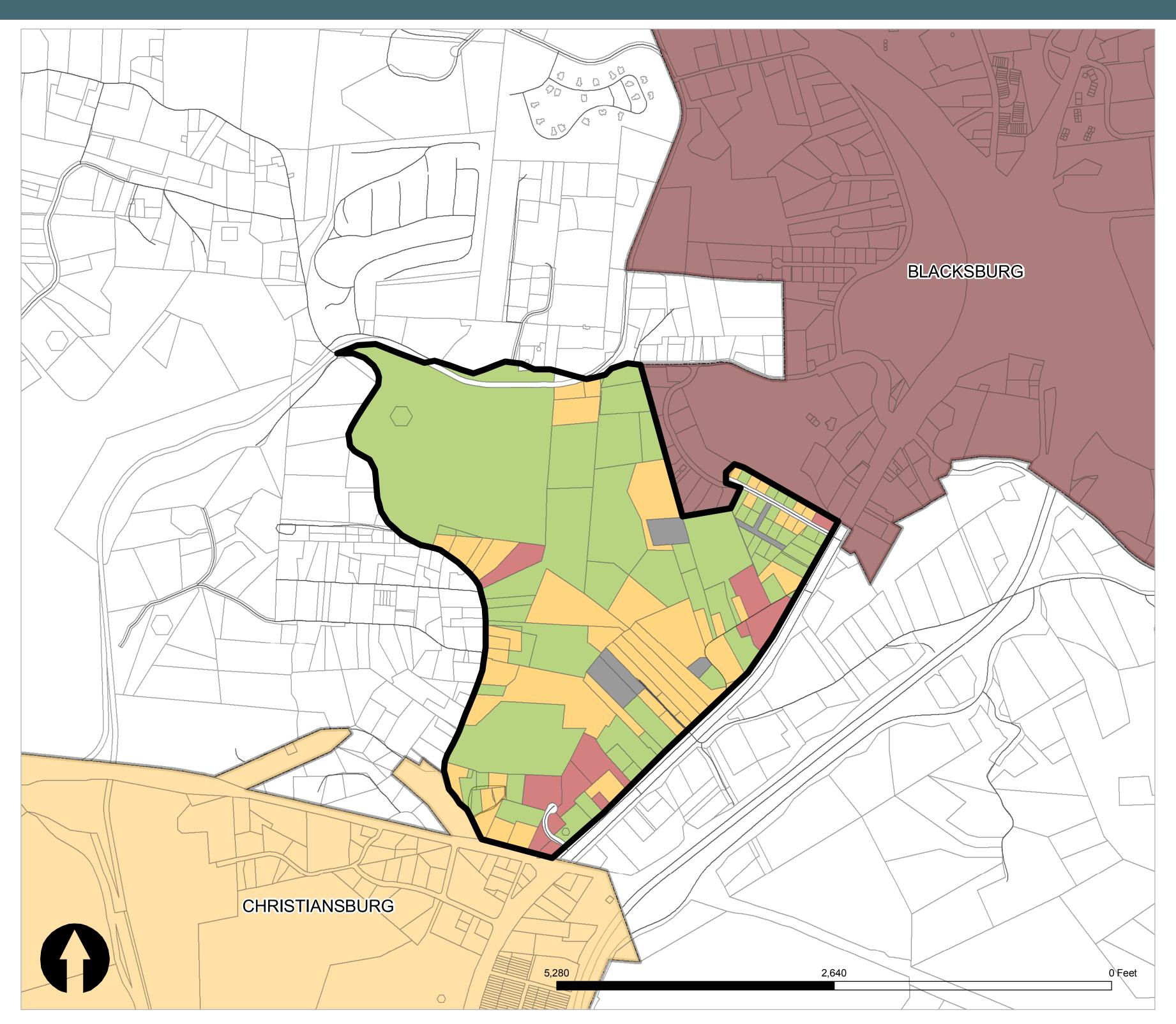
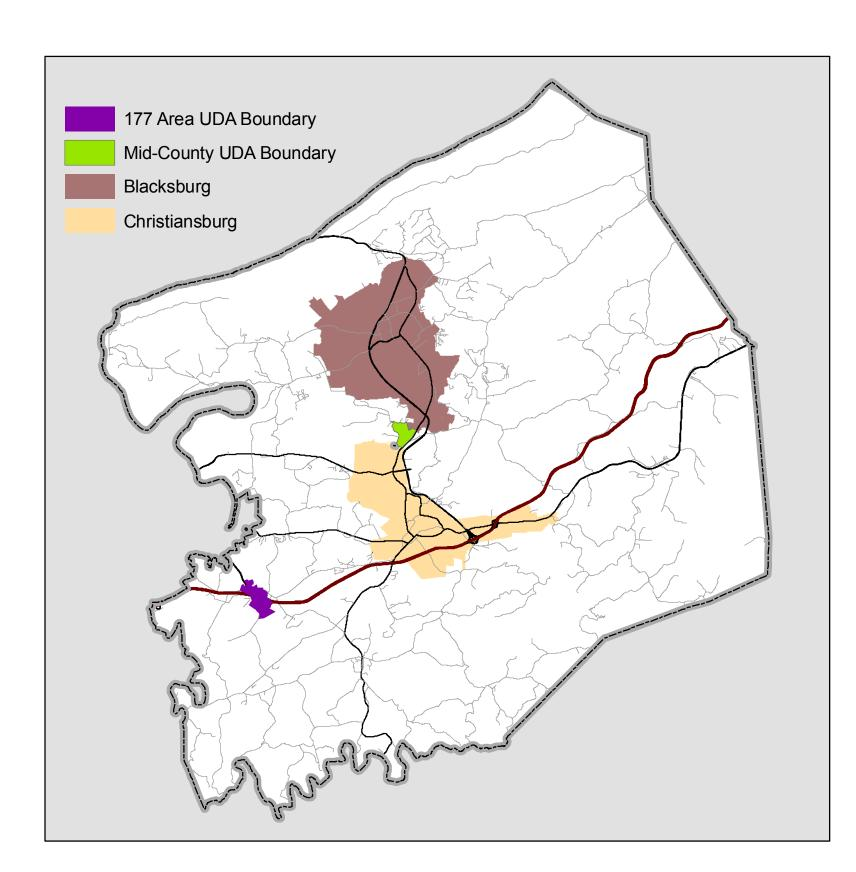
Proposed Urban Development Areas Montgomery County, Virginia

Working Map for Review Purposes - March 15, 2011



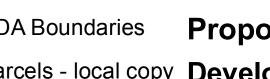
Mid-County Urban Expansion Area



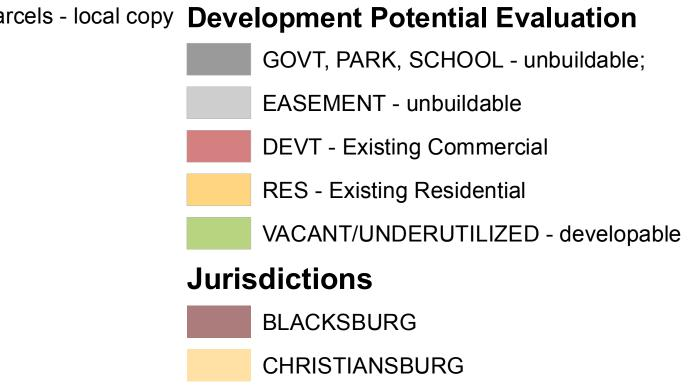
Lege	end
	UDA
	Pare



177 Corridor Interchange Area. Colored parcels are proposed for UDA.



Proposed UDA Parcels



Development Potentia

Vacant/Underutilized Developed - Commercial Developed - Residential Govt, public, school, park Total

Summary **Total Vacant/Underut UDA Acreage Require**

ial	Urban Expansion Acres	177 Corridor Acres *	Total Acres	Development Potential
	176	237	414	developable
al	18	136	154	redevelopable
	72	73	146	redevelopable
rk, ROW	7	5	12	undevelopable
	274	452	726	

* This acreage is a subsection of the 177 Study area, concentrating around the I-81 Interchange area.

itilized within Proposed UDA		414	
rements:	10 Year (No less than) 20 Year (No more than)	204 448	VDOT Local Government Assiste Prepared by Renaissance Plann March 15, 2011

stance Grant nning Group